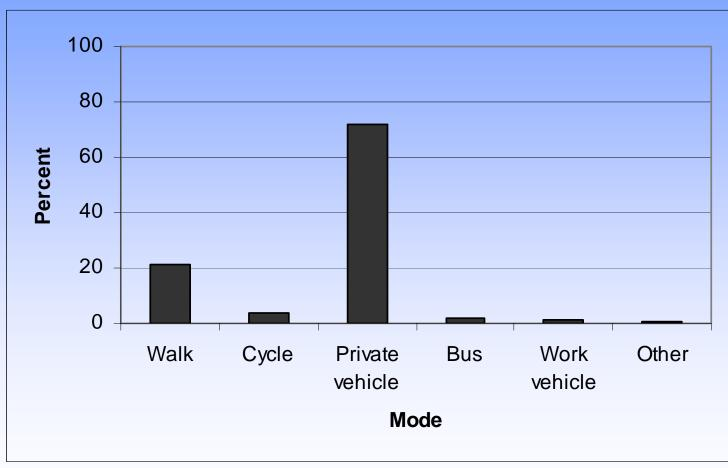


Locality walking study 1 Massey & Te Atatu Peninsula

 On street survey of mode choice in the trip to the dairy 635 interviews with people > 16 years Interviews conducted outside 12 dairies - 6 in each locality 12 items questionnaire 70% response rate



Mode choice in the trip to the dairy







Mode choice by location

- Women were significantly more likely to walk than men
- No difference by age
- Massey
 - Walking 16 % of trips to the dairy
 - Driving 79% of trips
- Te Atatu Peninsula
 - Walking 26% of trips
 - Driving 65 % of trips





Walking times/distance

- Mode choice was related to estimated travel time
- 75% of those who walked to the dairy estimated the trip took 10 mins or less (5 mins or less for about half)
- 31% of those who drove estimated that to walk would take 10 mins or less





Reason for mode choice

Main reason	Walk (%)	Private vehicle (%)
Quickest way	28.35	29.64
Cheapest way	6.3	0.68
Most convenient	22.83	29.64
The weather	13.39	2.49
Had to carry things	0.79	6.11
Going or coming back from somewhere	3.15	21.27
Fitness/exercise	8.66	0
Children	0.79	2.26
Work	0	2.49
Other	15.75	5.43





Locality walking study 2 Massey & Te Atatu Peninsula

 Photovoice: characteristics associated with pleasant and unpleasant neighbourhood walking

10 residents in each locality

Data: photos and place-based talk on neighbourhood walkability



Photovoice: What makes walking pleasant?

Te Atatu Peninsula

- Coastal and wetland walkways
- Proximity to native plant and birdlife
- Views of sea and city
- Safe quiet streets

Massey

- Attractively landscaped parks
- Elevated views and outlooks
- Remnant pockets of natural spaces (eg waterways)
- Proximity to some amenities





Te Atatu Peninsula



..every one can enjoy the view while walking

Te Atatu Peninsula



This could look like anywhere in the Waitakeres but it is not, you don't have to drive to get that feeling you are out of Auckland



Walkways like this through parks and waterways are relaxing and peaceful to walk through - away from the busy main roads. Would be nice to have more of these to get us from A to B.



Makes the walk worthwhile

Access to nature

'I like seeing nature, like this park beside us here there's lots of ducks in it sometimes. In the middle of all these houses, there's ducks.... So you think oh it's not so poisonous and yucky around here after all. There's actually animals that are alive and no one is feeding them, so they're living off nature, you know'





Photovoice: What makes walking unpleasant?

Te Atatu Peninsula

- Main road traffic volumes and footpath safety
- Areas in need of maintenance
- Graffiti/vandalism

Massey

- Unsafe footpaths and roads
- Physical barriers to walking
- Obscured park entranceways
- Rubbish/safety
- Graffiti/vandalism
- Pylons







Gardens encroaching on the footpaths can make walking difficult particularly when the footpath is right by the road with no grass verge and the road is a busy one where vehicles tend to be speeding. (Triangle Rd)



Children step out onto the road, there is no room scarey!!! (Don Buck Rd)

Verge/safety



Like: Grassed verge between path and road... a gap between you and the next speeding car (Sunpark Place)



Safe!!

Te Atatu Peninsula

Alleyways



Like: Alleways, easy access



Dislike: Convenient but water collects in heavy rain to 6" deep and remains until dried by weather (Glenhaven to Piriti Walkway)

Park and walkway entrances



When approaching walkways I will sometimes feel anxious about who might be hiding in there – especially when the entrance is overgrown like this one

(Lanham Lane to Triangle Park)



Local park entrance: not inviting at all, quite scary, no signage, not obvious

Te Atatu Peninsula

Sights of dis-ease



...besides being visually disturbing, left me with a feeling of unsafeness in this street – (Lilburn Rd)



Idiots running rampant

Rubbish/safety



This park my family and I visit often.... bottles lying around that my young children would more than happily go and have a swig on, it's unsightly and potentially harmful (Triangle Park)



Condom on the footpath! It is not a pretty sight if you are walking on the street with your kid (Reynella Reserve)

Gullies – barriers to access




I can see the park from Rita's house but it's 700m to walk there because there's no access across the creek



Can't get to these houses unless I walk about 800m round the creek

Vandalism



This bridge is great – it links two neighbourhoods and is a shortcut for me for walking to playcentre (between Tirangle Rd and new subdivision off Lincoln Park Ave – Caffreys Ave)

BUT the new bridge is already wrecked – vandals have kicked off all the picket rails



Do the localities differ on some of the known determinants of walking?

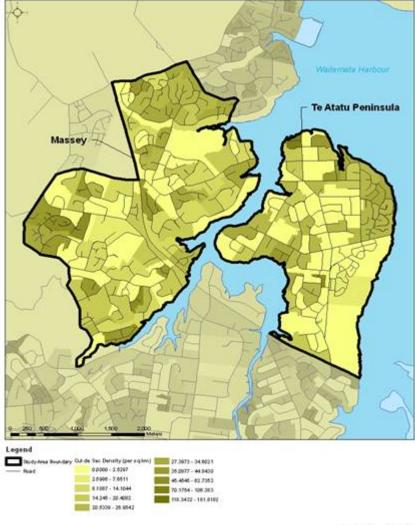
- People variables
 - NZDep
 - Car ownership
- Urban form variables
 - Dwelling density
 - Connectivity
 - Cul de sac density
 - Intersection density
 - Access to services and amenities
 - Topography
- Aesthetics
 - Waterways, parks, pylons



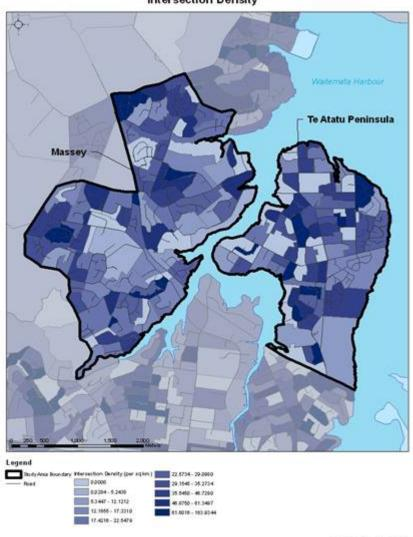


Connectivity

Massey and Te Atatu Peninsula Cul de Sac Density



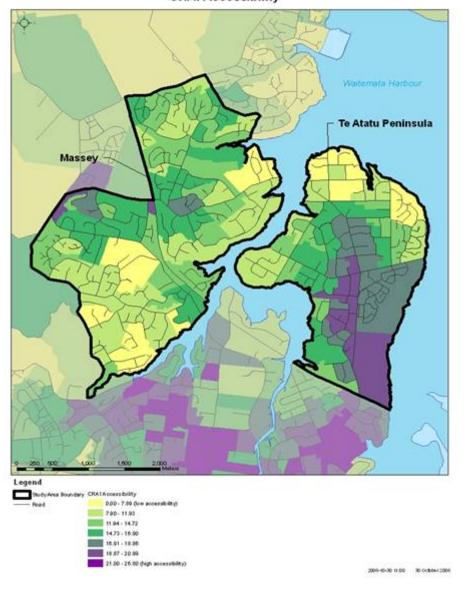
Massey and Te Atatu Peninsula Intersection Density



2006-10-00 tt 00 XII-0-0684 2006

Accessibility – services and amenities

Massey and Te Atatu Peninsula CRAI Accessibility



- Mean Meshblock
 Accessibility index score
 (0-27 range):
 - Massey 12.4
 - Te Atatu Peninsula 14.4
- Low accessibility overall in both localities
- Urban form

Te Atatu Peninsula – centrally located service hub

Massey – peripheral location of resources

Aesthetics – waterways/parks/pylons

Massey and Te Atatu Peninsula Pylons, Powerlines, Rivers and Parks





Green space

Te Atatu Peninsula – more contiguous green spaces

Massey – many small parks

Waterways

TAP -Coastal access at sea level Massey – streams – potenital walkways

Pylons

Massey 2.9 per sq km TAP - .4 per sq km

Conclusions

- Mode choice in trips to the dairy differed
- Perceptions and experiences of locality walkability common attributes but varied prominence in 2 localities
- Minimal differences in mapped walkablity factors (other than slope and aesthetics)
- Perceptions vs objective measures -slope/connectivity/ aesthetics
- Change strategies
 - Waterways as access ways in Massey
 - Prompt response to incivilities fragility of feelings of safety
 - Entranceways and alleyways reducing dis-ease
 - Using 'the weather', fitness and cost in behaviour change strategies
 - Clustered amenity access
- BUT time budgets speed and convenience are hard to beat



