

## Neighbourhood Accessibility Planning

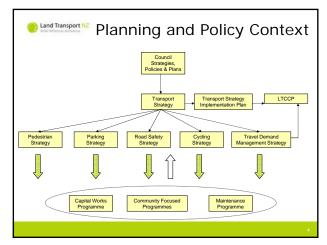
Jane Mudford, Jo Carling & Fi McKay

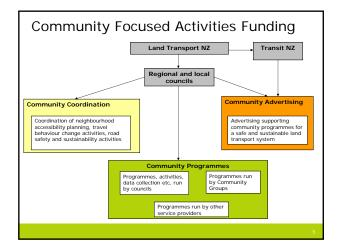
#### Land Transport NZ

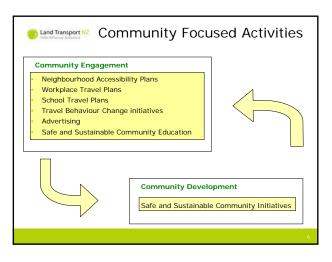
## Neighbourhood Accessibility Planning

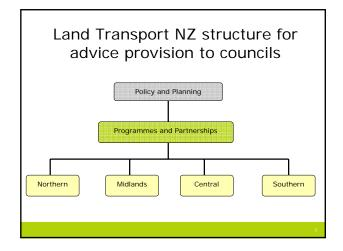
- A community based means of facilitating the provision of safe access for all ages of pedestrians and cyclists.
- Expands Safer Routes project, so that funding can be applied for in 'strategically significant areas'. E.g. at public transport connection locations.
- Safety focus will be maintained by promoting the application of neighbourhood accessibility planning projects in areas with safety issues. Council Road Safety Action plans are an important promotion mechanism.













## Project Benefits and Outcomes - Dunedin City Council

- Community Investment
  - ≻Retail
  - >Other government agencies
- Community groups
- Community Buy In
- Media Interest
- Mayoral and Councillor participation



#### Project Benefits and Outcomes - Nelson City Council

- Community consultation enabled an improved understanding of actual community issues
- Information collected used to help prioritise and justify actions
- Media Interest



## Project Benefits and Outcomes - Tauranga City Council

- · Multi-party involvement in the project
- Community Participation

Kids on feet walking initiative

- Information collection used to prioritise and justify infrastructure
- Improved council community relationship
  Community involvement in site audits and community surveys





## Project Benefits and Outcomes - Invercargill City Council

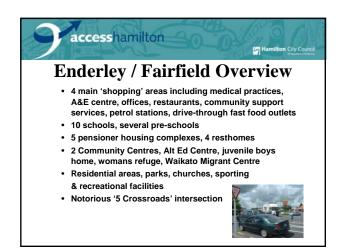
#### Community Investment

- Rugby club have donated land to be used for a walk/cycle path
- Community Involvement
  - Initial progress made with establishing advocacy group
  - Walking school bus established
- ≻Facilitated creation of Mobility scooter/Powered chair association
- Improved inter-department integration and co-ordination
- >New regular meetings to co-ordinate work and resources
- >Intersection campaign programme

## Councils interested in seeking funding.....

- Dunedin City Council
- Manukau City Council
- Invercargill City Council
- Porirua City Council
- Palmerston North City Council
- Whangarei City Council
- ARTA Draft Sustainable Transport Plan
- Hamilton City Council







# accesshamilton

#### Insoll (National averages in brackets)

- Resident Population: 2562
- Median Income: \$11480 (\$18500)
- Unemployment rate: 22.4% (7.5%)
- Ethnic groups: 58.6 European (80.1%)
- Avg annual household spending transportation: \$4822 (\$7358)

#### Chartwell (National averages in brackets)

- Resident Population: 2313
- Median Income: \$24300 (\$18500)
- Unemployment rate: 6.3% (7.5%)
- Ethnic groups: 91.7% European (80.1%)
- Avg annual household spending transportation: \$9362 (\$7358) (Source : Census 2001)

17



























