2006 NZ Walking Conference Christchurch



Introducing Professionals to Planning & Design for Walking

Glen Koorey
University of Canterbury
Christchurch



Presentation Outline

- Pedestrian Planning/Design Training in NZ
 - Historical Situation
 - New Landscape
- Case Study
 - Cycle/Planning Design in NZ
- Where to Go from Here
 - Topics to Cover

Intro – My Training as a Traffic Engineer...



BE(Civil) 1988-91, Univ. of Canterbury

■ Total lectures: ~1150 hrs

Total on transportation: ~90 hrs

■ Total on pedestrians: ~0.5 hr

No. of times "pedestrians"/"walking" are mentioned in all my notes: 11 times

ME(Civil) 1992-93, Univ. of Canterbury

Total lectures (trptn): ~150 hrs

■ Total on pedestrians: ~1 hr + 1 study

No. of times "pedestrians"/"walking" are mentioned in all my notes: 12 times



Industry Training...

- Road Safety Engineering Workshop, 1996
 - 32 hrs of lectures
 - ½ hr on Pedestrian Facilities
- Fundamentals of Traffic Eng Course, 2005
 - 30 hrs of lectures
 - 75 mins on "Buses, Cycles, Pedestrians & Street Lighting"!

Most ped'n info picked up from research, conferences and plain old experience...



Situation to Date

- Historically little planning/design consideration for pedestrians
 - "How hard is it to walk?"
 - "How hard is it to design a footpath?"
- Everyone is a pedestrian
 - Pedestrian planning affects everyone
 - BUT no-one (usually) advocates for it
- Previously a lack of professional guidance
 - National standards/guidelines
 - Industry Training & Tertiary Education

How Hard Can It Be...?







New Guidance Tools


- Resources/Guides now available
 - Austroads Guide Part 13: Pedestrians
 - RTS14: Guidelines for facilities for blind and vision-impaired pedestrians
 - LTNZ Pedestrian Planning and Design Guide
 - Non-motorised User Audit and Review (UK)
- Being developed here
 - Local authority benchmarking
 - "Walking-friendly" ratings (street reviews)
 - Practitioner "Walkability" tools

National Walking/Cycling Strategy (Feb 2005)



"Getting there — on foot, by cycle"

- Supported at Govt by
 - NZ Transport Strategy (2002)
 - Land TransportManagem't Act (2003)
 - Implementation
 Steering Group
 (MoT/LTNZ, 2005)



2006-09 Strategic Implementation Plan



- Ten new initiatives + current activities
 - 1. Research, monitoring/evaluation action plan
 - Transport sector alignment review
 - 3. Decision-maker communication action plan*
 - 4. 'Getting There' Information Centre
 - Workforce development action plan**
 - 6. Model communities programme
 - 7. RCA bench-marking Programme
 - 8. Strengthening user group networks
 - 9. Long-distance cycling project
 - 10. Expansion of road user training / education

How Hard Can It Be...?








We're "Getting There"...

- 2006 Fundamentals of Traffic Eng Course
 - 90 mins on Pedestrian Facility Design
 - 75 mins on Trpt Sustainability / TDM
- ENTR606: Advanced Traffic Engineering
 Uni. of Canterbury Master Eng in Trptn (MET)
 - 5/36 hrs on Pedestrian Planning/Design
 - Pedestrian/cycle review of road section (20%)
 - More coverage in other MET courses too

What about dedicated industry training?

How Hard Can It Be...?





Case Study: Cycle Planning/Design in NZ



- Development of Practitioner Tools
 - Cycle Network & Route Planning
 Guide (CNRPG) LTSA
 - Cycle Design Supplement Transit
 - Walking/Cycling Strategy Best Practice Guidelines - LTNZ
- Development of Training Courses
 - Fundamentals of Planning and Design for Cycling - Transfund



"Fundamentals of Cycle Planning/Design" Course



Rike**NZ**

- One-day training course
 - Detailed cycle planning/design
 - Courses managed by BikeNZ
 - Presented by specialists in cycle provision
- For Planners/Engineers/Road Safety staff
 - Over 350 people trained since 2003
 - "Community/Advocate" places also provided
 - Self-funding via course fees

"Fundamentals of Cycle Planning/Design"



Project History

- Work on course proposal started Dec 2000
 - Industry survey, Feb 2001
- Transfund approved funding, Aug 2002
 - Development by consortium of 4 experts
- Pilot training course, Jun 2003
 - Transit/Transfund/LTSA/External Peer Review
- First Industry Courses, Sep 2003
 - 17 courses since in 12 different cities
 - Also part of Akld/Canty Uni. Masters courses

"Fundamentals of Cycle Planning/Design"



Course Structure

- One-day courses
 - 8.30am 4.30pm
 - Usually two presenters per course
- Series of Powerpoint Presentations
 - Slide handouts for note taking
 - Some case studies for discussion
- Course Notes also supplied
 - Intended for in-depth study afterwards
 - Reference resource for attendees

Auckland, Apr 2006





Napier, Aug 2006





"Fundamentals of Cycle Planning/Design"



Training Course Outline

- 1. Introduction
- 2. Meeting Cyclists' Needs
 - NZ Context, Cyclist Attributes/Needs
- 3. Planning for Cycling
 - Routes/Networks, Getting Data, Priorities
- 4. Cycling between Intersections
 - Cycle Lanes, Paths, Bridges/Tunnels

- 5. Cycling through Intersections
 - Crossings, Signals, Roundabouts
- 6. Putting it all together
 - Implementation, Funding, Evaluation
- 7. Brickbats and Bouquets
 - The Good, the Bad, the "Interesting"...



And it's a Winner!

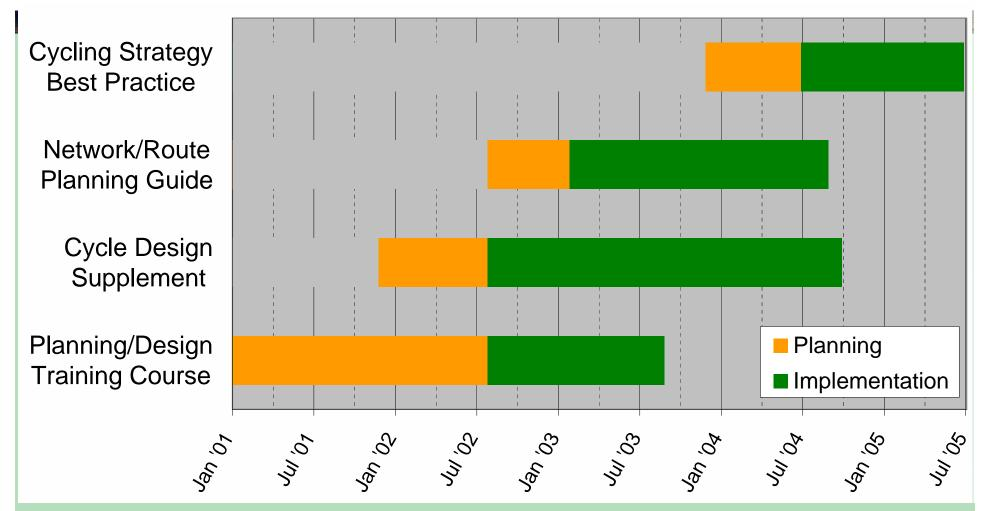
- 2004/05 CANCycle-Friendly Awards
 - Best Cycling Promotion





Timeframe of Cycle Plann'g/Design Initiatives





Reverse of Ideal Order

The Cycle Planning/Design "Family"



- "Introduction to Cycle Planning/Design"
 - ½-day course
 - For managers & decision-makers
 - First course run in Wellington, Aug 2006
- "Advanced Cycle Planning/Design"
 - 2-day course
 - Incl. field work and practical design exercises
 - Planning for this now underway with LTNZ

Contact BikeNZ for future courses

Where should we hold our 2007 courses?

How Hard Can It Be...?







Where to Go From Here

- Develop a Similar 1-day Course
 - "Fundamentals of Planning/Design for Walking"
 - Based on New LTNZ Guide
- Consider Development of Other Courses
 - ½-day "Intro" courses
 - 2-day "Advanced" coursesOR hold combined walking/cycling courses?
- Still need to get more pedestrian planning/design into tertiary education
 - Esp. at undergrad level (Eng, Planning, Geog)

Walking Planning/Design: Basic Topics to Cover



- NZ Context
 - Historical Provision
 - Govt Policies/Strategies
 - National Guidelines
- Pedestrian Needs
 - Types of Pedestrians
 - Walking Characteristics
 - Injury/Crash Risks
- Pedestrian Planning
 - Walkable Communities
 - Barriers to Walking
 - Walking Strategies
 - The "Five C's"

- Pathway Design
 - Path Widths, Geometry
 - Obstructions
 - Surfaces/Maintenance
- Crossing Design
 - Traffic/Land Use Issues
 - Crossing Aids/Facilities
 - Delay Estimation
- Pedestr'n Audit/Review
 - Walkability Measures
 - Audit/Review Methods
- Evaluation/Funding
- Case Studies Good/Bad



Further Information

- For info about:
 - Master Eng Trptn (MET) Course Content
 - Fundamentals of Traffic Eng Course, Feb 2007
 - Cycle Planning/Design Courses 2007
- Glen Koorey
 - Dept of Civil Eng, University of Canterbury
 - Glen.Koorey@canterbury.ac.nz
 - http://www.civil.canterbury.ac.nz

Thank You!

Any Questions?



Join the University of Canterbury
Master of Engineering in Transportation
(MET) Postgraduate Programme

- Part-time study available for practitioners
- Visit www.met.canterbury.ac.nz for more info